

South Carolina Department of Health and Environmental Control

Western Capacity Use Area Groundwater Management Plan Development

Bureau of Water

PLANNING



- ASSESSMENT -- RESOURCE MANAGEMENT-- DEMAND FORECASTING -

Assumption: The responsible management of

South Carolina's water resources is beyond the

scope of any single agency or organization and requires cooperation and shared responsibility

amongst all agencies and water users

Informed

REGULATION



- **GROUNDWATER AND SURFACE WATER** PERMITTING -
 - DESIGNATION AND MANAGEMENT OF **CAPACITY USE AREAS-**
- STAKEHOLDER EDUCATION, TRAINING AND ENGAGEMENT-





- RESEARCH -
- TOOL DEVELOPMENT -
- PUBLIC ENGAGEMENT -
- TRAINING AND EDUCATION -



























CDM Smith

PLANNING



- ASSESSMENT -- RESOURCE MANAGEMENT-

- DEMAND FORECASTING -

ANDERSON REGIONAL JOINT WATER SYSTEM

Informed

GreenvilleWater

REGULATION



- **GROUNDWATER AND SURFACE WATER PERMITTING** -
- DESIGNATION AND MANAGEMENT OF **CAPACITY USE AREAS-**
- STAKEHOLDER EDUCATION, TRAINING AND ENGAGEMENT-







science for a changing world









- RESEARCH -
- MODELING -
- TOOL DEVELOPMENT -
- PUBLIC ENGAGEMENT -
- TRAINING AND EDUCATION -





SC Rural Water Association





















US Army Corps of Engineers







Water Quantity Programs

Groundwater Use and Reporting

- Since the 1970s
- Issue permits in designated capacity areas of the coastal plain over for use over **3 million** gallons in any month (~1in of water per week for 28 acres or average use for 1000 people)
- Users outside of Capacity Use Areas must register wells if well or well system will use over 3 million gallons in any month
- All registered and permitted groundwater withdrawers report their annual water use to the Department

Surface Water Withdrawal, Permitting and Reporting

- Since June 2012
- Issue permits / registrations statewide if over 3 million gallons in any month
- All registered and permitted surface water withdrawers report their annual water use to the Department



Groundwater Use and Reporting Act Legislative Declaration of Policy

"The General Assembly declares that the general welfare and public interest require that the groundwater resources of the State be put to beneficial use to the fullest extent to which they are capable, subject to reasonable regulation, in order to conserve and protect these resources, prevent waste, and to provide and maintain conditions which are conducive to the development and use of water resources."



Groundwater Management Planning

After notice and public hearing, the department shall coordinate the affected governing bodies and groundwater withdrawers to develop a groundwater management plan to achieve goals and objectives stated in [Legislative Declaration of Policy].

In those areas where the affected governing bodies and withdrawers are unable to develop a plan, the department shall take action to develop the plan.



Groundwater Balance

Groundwater
Deposits
Recharge
Surface water inflow
Water injection



Change in Groundwater Storage (Savings)

Lowering of water table System compaction



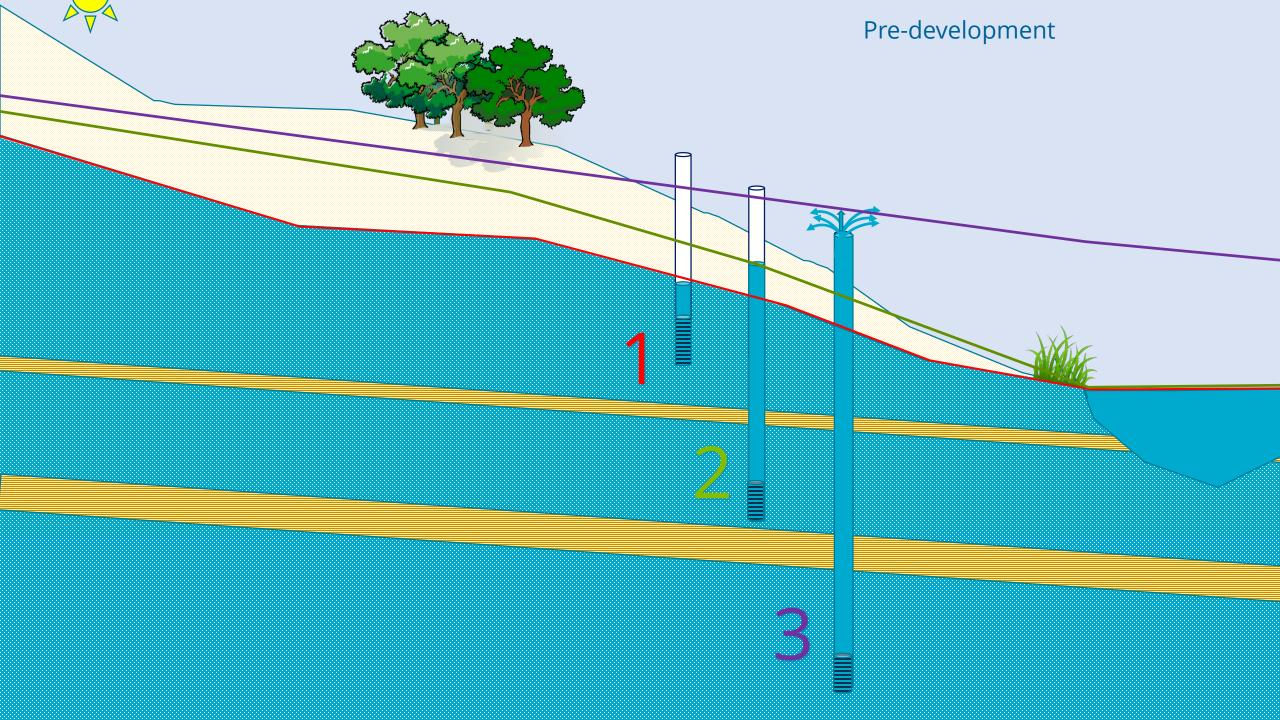
Natural Withdrawals

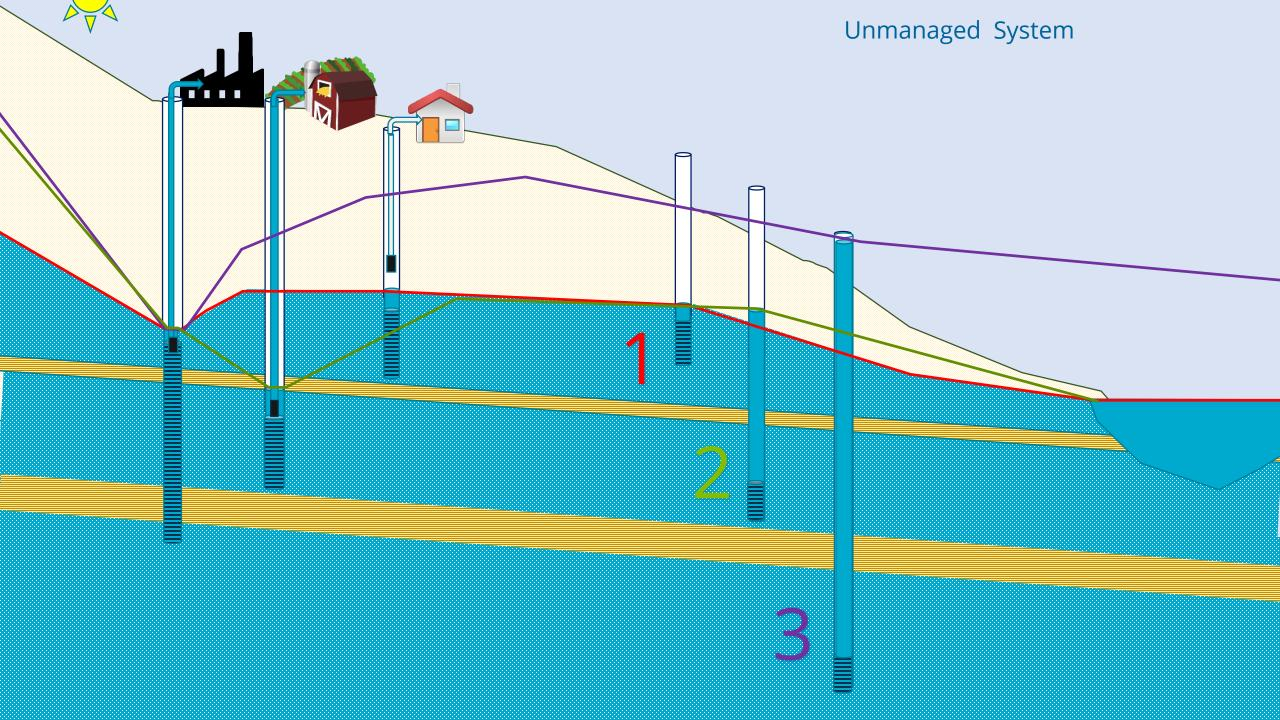
Surface water discharge Springs Evapotranspiration

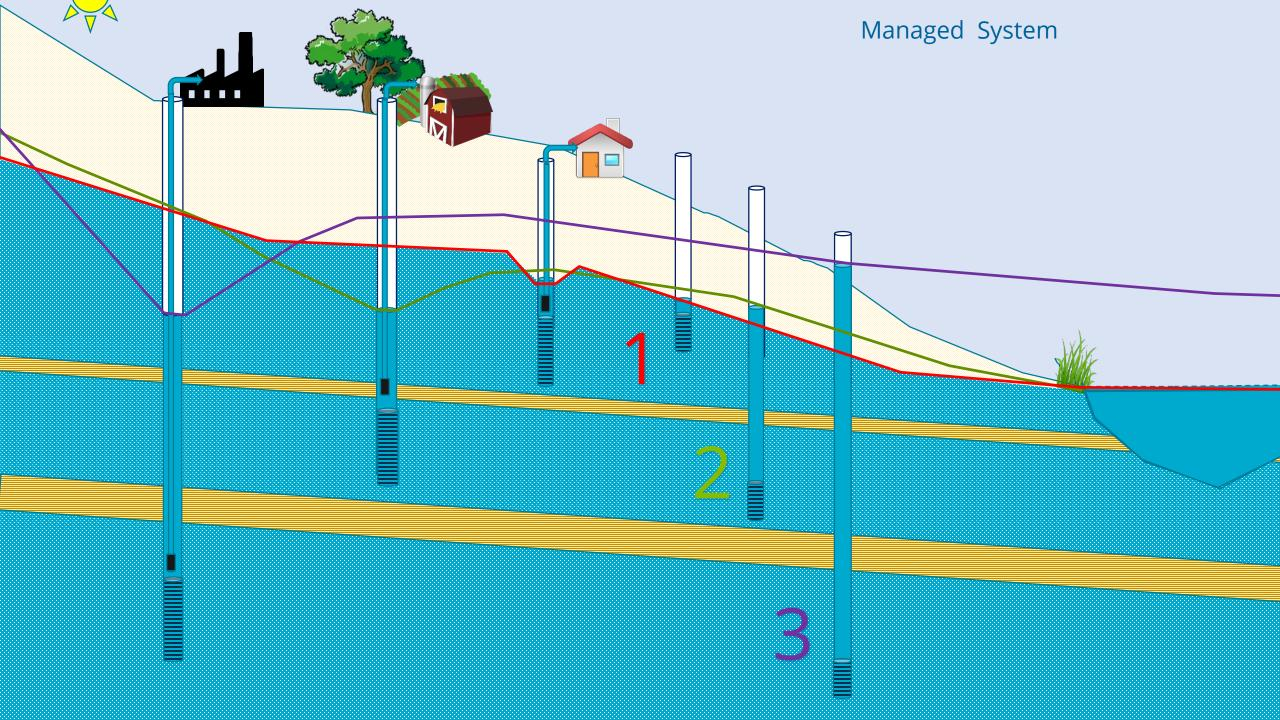


Well Withdrawals

Water supply Industrial Irrigation







dhec South Carolina Department of Health and Environmental Control

Spring 2019

Summer 2019

Fall 2019

Convene Planning Workgroup	Open House Forums	Finalize Plan & Submit to DHEC Board
Publish full calendar of meetings and workgroup members	Input from stakeholders on the draft Groundwater Management Plan	Additional public hearing prior to Board vote
Written comments from public shared with workgroup		Review & issue permits consistent with the plan



South Carolina Department of Health and Environmental Control

Questions?



South Carolina Department of Health and Environmental Control

Example Groundwater Management Plan

Waccamaw Capacity Use Area



Waccamaw GWMP Table of Contents

Executive Summary Groundwater Level Trends

Introduction Current Groundwater Demand

Definitions Groundwater Demand Trends

Geo-Political Structure Population, Growth, and Water Use Projections

Regional Description Groundwater Management Strategy

Groundwater Management Plan Reports



dhec South Carolina Department of Health and Environmental Control

Groundwater Level Trends

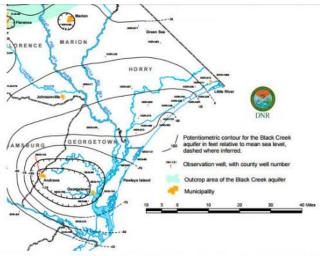


Figure 8. Water level map for the Black Creek Aquifer (Crouch Branch), 2004. Source: Hockensmith, 2008, SCDNR Water Resources Report 47.

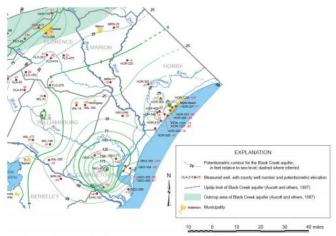


Figure 9. Water level map of the Crouch Branch Aquifer, 2015. Source: Wachob and Czwartacki, 2015, SCDNR Water Resources Report 59.

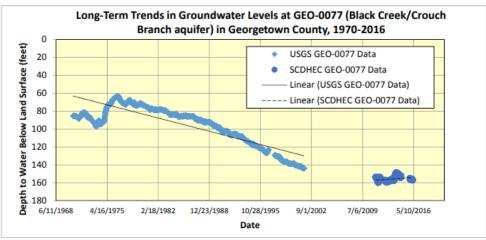
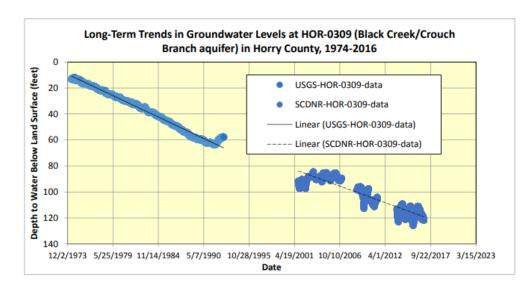


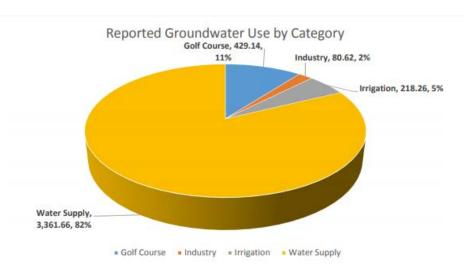
Figure 10: Long-Term Trends in Groundwater Levels at GEO-0077 in Georgetown County, 1970-2016





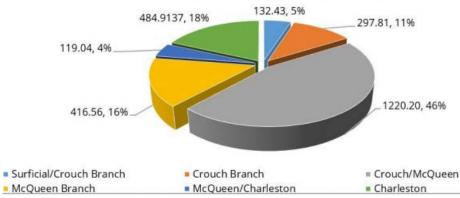
dhec South Carolina Department of Health and Environmental Control

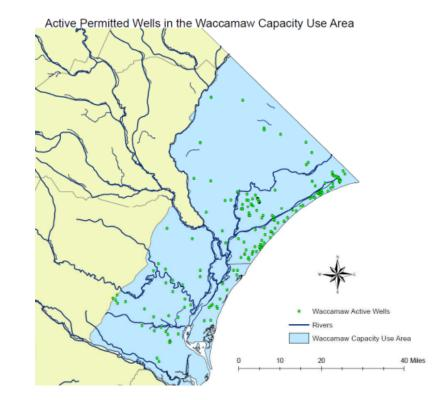
Current Groundwater Demand



Category	Georgetown County	Horry County	Totals
Golf Courses	2	22	24
Industry	4	3	7
Agricultural Irrigation	1	7	8
Public Water Supply	5	6	11
Totals	12	38	50

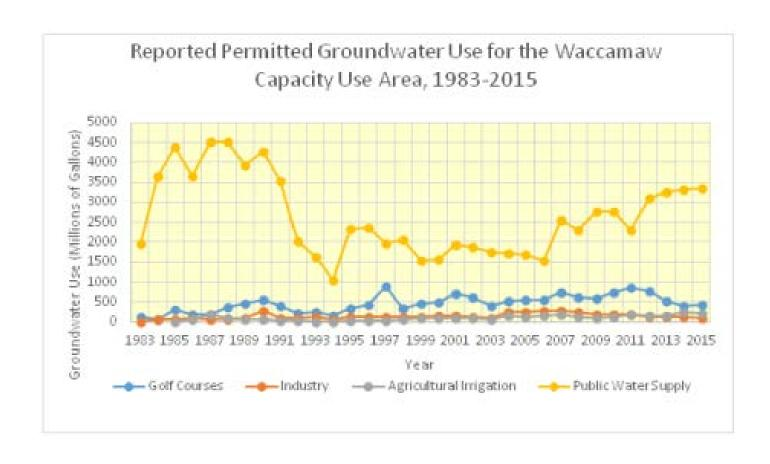
Groundwater Use by Aquifer for Horry County, 2015







Groundwater Demand Trends



IEC South Carolina Department of Health and Environmental Control

Population, Growth, and Water Use Projections

Population Counts and Projections 2000-2030								
County	April 1, 2000 Census	April 1, 2010 Census	July 1, 2015 Projection	July 1, 2020 Projection	July 1, 2025 Projection	July 1, 2030 Projection	Projected Change	Projected Percent Change
Georgetown	55,797	60,158	61,300	62,500	63,800	65,100	9,303	17%
Horry	196,629	269,291	294,600	319,900	345,800	371,700	175,071	89%
Waccamaw Area	252,426	329,449	355,900	382,400	409,600	436,800	184,374	73%

Table 9. Total projected groundwater demand-Waccamaw Area (million gallons).

	2015	2020	2025	2030		
Water Supply	3361.66	3,770.66	4,229.43	4,744.01		
Other	728.03	816.61	915.96	1,027.40		
Total MGY	4,089.69	4,587.27	5,145.39	5,771.41		
Total MGD	11.20	12.57	14.10	15.81		



Strategy #1: Identify areas where a leveling and/or reduction in pumping is appropriate.

Prior to each permit renewal cycle, SCDHEC will consider the best available information on the geologic and hydrogeologic characteristics of the aquifer(s) and groundwater withdrawals of the area to protect against or abate unreasonable, or potentially unreasonable, adverse effects on the aquifer(s) and water users of the Waccamaw Area.



Strategy #2: Review of permit applications based on demonstrated reasonable use.

Proposed withdrawals will be evaluated considering reasonableness of use and need, aquifer(s) being utilized, potential adverse effects on adjacent groundwater withdrawers, previous reported water use, anticipated demand for the proposed activities, availability of alternate water sources and reported water use at facilities with similar activities. Applications for groundwater withdrawal will incorporate a "Water Use Plan" or a "Best Management Strategy" detailing actual or proposed water use activities and all conservation techniques for site specific water management



Strategy #3: Establish a comprehensive groundwater monitoring program.

With increased population and a growing industrial base, water demand (from both surface and groundwater) is increasing at an expanding rate. Although water level declines are a normal response to groundwater withdrawals, not stabilizing these declines may cause serious impairment to the aquifers and groundwater quality of the region. SCDHEC will pursue partnerships with local entities, groundwater users and other agencies (both Federal and State) to facilitate the most effective use of resources in designing and maintaining a monitoring network for the Waccamaw Area.



Strategy #4: Establish a conservation educational plan for the general public and existing groundwater withdrawers.

Water conservation has increasingly become a cornerstone to the development of water management strategies.



Strategy #5: Regulation and Planning.


The Groundwater Use and Reporting Act provides for regulation of water withdrawals in South Carolina. Groundwater regulation is necessary to protect and provide for the long-term sustainability of the resource. As data are developed on the groundwater resources of the designated Capacity Use Areas, the regulations should will be reviewed to ensure that sufficient and adequate protection of the resource is provided.



Groundwater Management Plan Reports

Every 5 years, or length of the permitting cycle, total annual groundwater withdrawals will be compiled and compared to available aquifer potentiometric maps. The report will include the following

- Listing of all permitted withdrawers, permitted withdrawal limits, and average groundwater withdrawal;
- Evaluation of withdrawal by category and by aquifer;
- Identification of areas of aquifer stress and all withdrawers utilizing the stressed aquifer(s).





Groundwater Evaluation Recommendations

- 1) Place a hold on the groundwater withdrawal rates for current permit holders in the Crouch Branch aquifer.
- 2) No new wells that increase withdrawal rates should be permitted for construction and production in the Crouch Branch aquifer. Keep in place until the Waccamaw Area undergoes its next 5-year review in 2024. At that time, the hold on new construction should be re-evaluated based on new water level information
- 3) Applications which propose to use the Crouch Branch aquifer should be diverted to the surficial, McQueen Branch, Charleston, or Gramling aquifers in Georgetown and Horry Counties as appropriate for the proposed use.



Groundwater Evaluation Recommendations

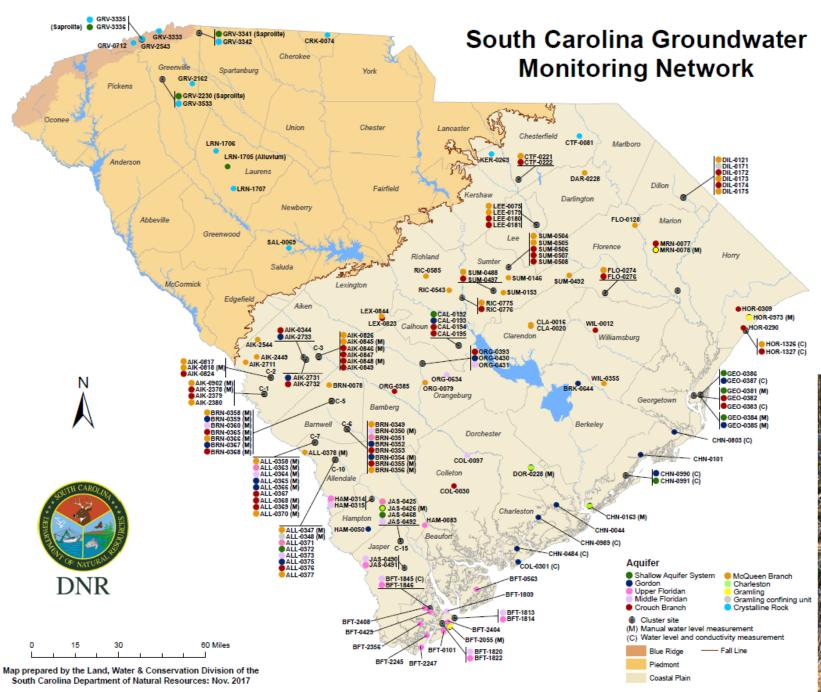
- 4) Encourage surface water as a source for future water demands.
- 5) Conduct a targeted public education campaign on water conservation practices and the extent of the current over-pumping evidence.
- 6) Each new and renewal permit for water supply wells should require that a water audit be conducted annually in accordance with the American Water Works Association policy statement for Water Loss Management, Metering and Accountability



Western Capacity Use Area

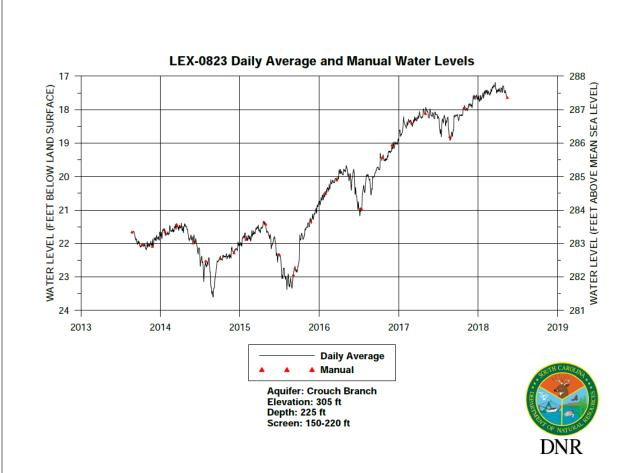


Groundwater Levels in the Western Capacity Use Area

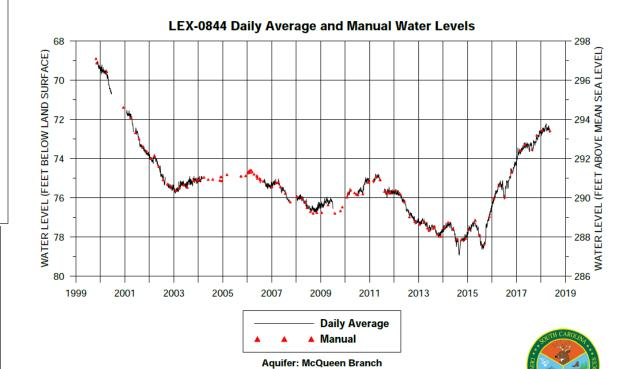






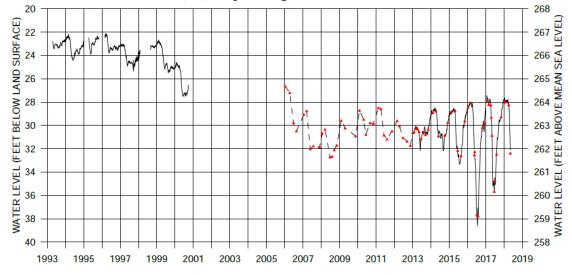


Lexington County



Elevation: 366 ft Depth: 522 ft Screen: 392-502 ft

AIK-0847 (C3) Daily Average and Manual Water Levels

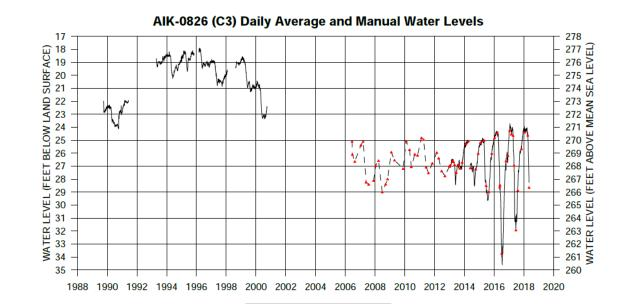


Daily average — Manual

Aquifer: Crouch Branch Elevation: 298 ft Depth: 193 ft Screen: 178-188 ft



Aiken County

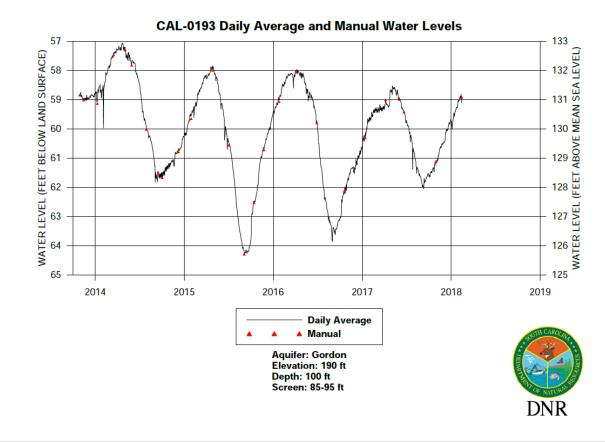


Aquifer: McQueen Branch Elevation: 295 ft

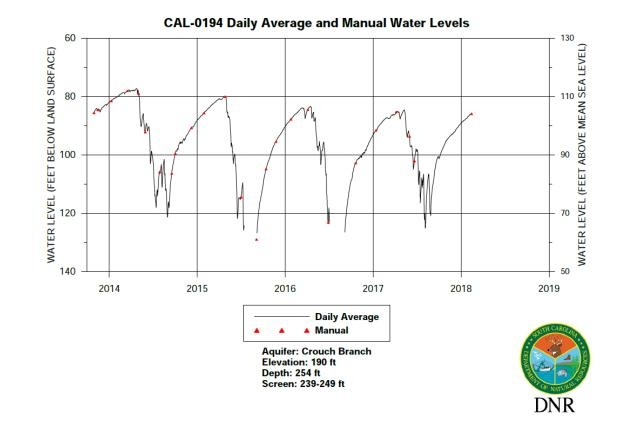
Daily average Manual

Depth: 500 ft Screen: 485-495 ft

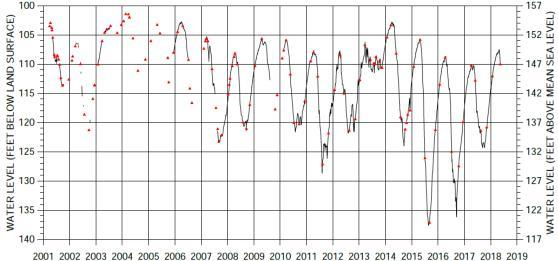




Calhoun County



ORG-0393 Daily Average and Manual Water Levels



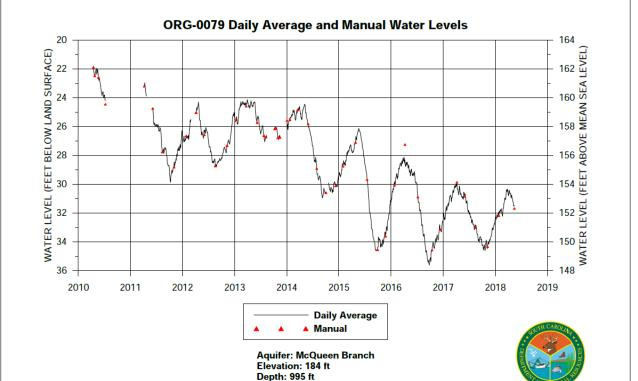
— Daily Average

▲ ▲ Manual

Aquifer: Crouch Branch Elevation: 257 ft Depth: 463 ft Screen: 423-463 ft

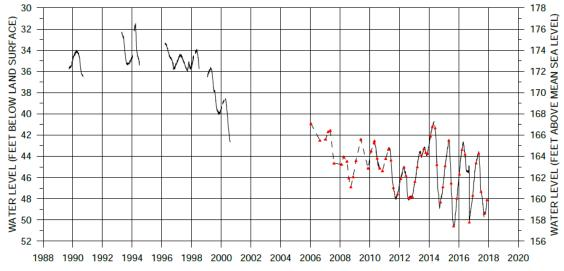


Orangeburg County



Screen: 843-974 ft

BRN-0353 (C-6) Daily Average and Manual Water Levels



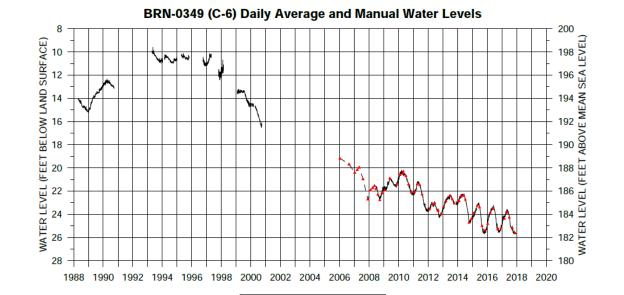
Daily Average

→ - → Manual

Aquifer: Crouch Branch Elevation: 208 ft Depth: 588 ft Screen: 573-583 ft



Barnwell County

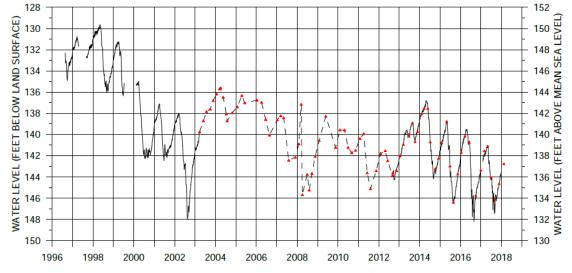


Aquifer: McQueen Branch Elevation: 208.6 ft Depth: 1045 ft Screen: 1030-1040 ft

─ Daily Average ▲ Manual



ALL-0376 (C-10) Daily Average and Manual Water Levels



▲ ▲ Manual

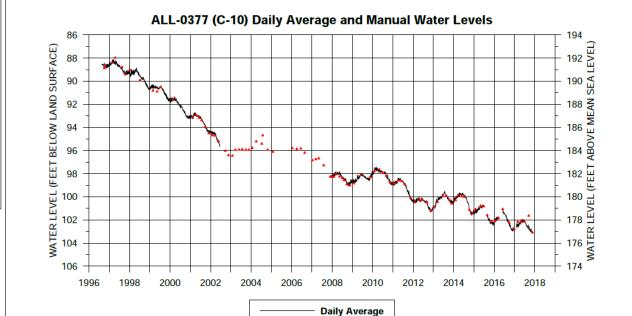
Aquifer: Crouch Branch

Daily Average

Elevation: 280 ft Depth: 994 ft Screen: 784-989 ft



Allendale County



Aquifer: McQueen Branch Elevation: 280 ft Depth: 1199 ft Screen: 1174-1194 ft

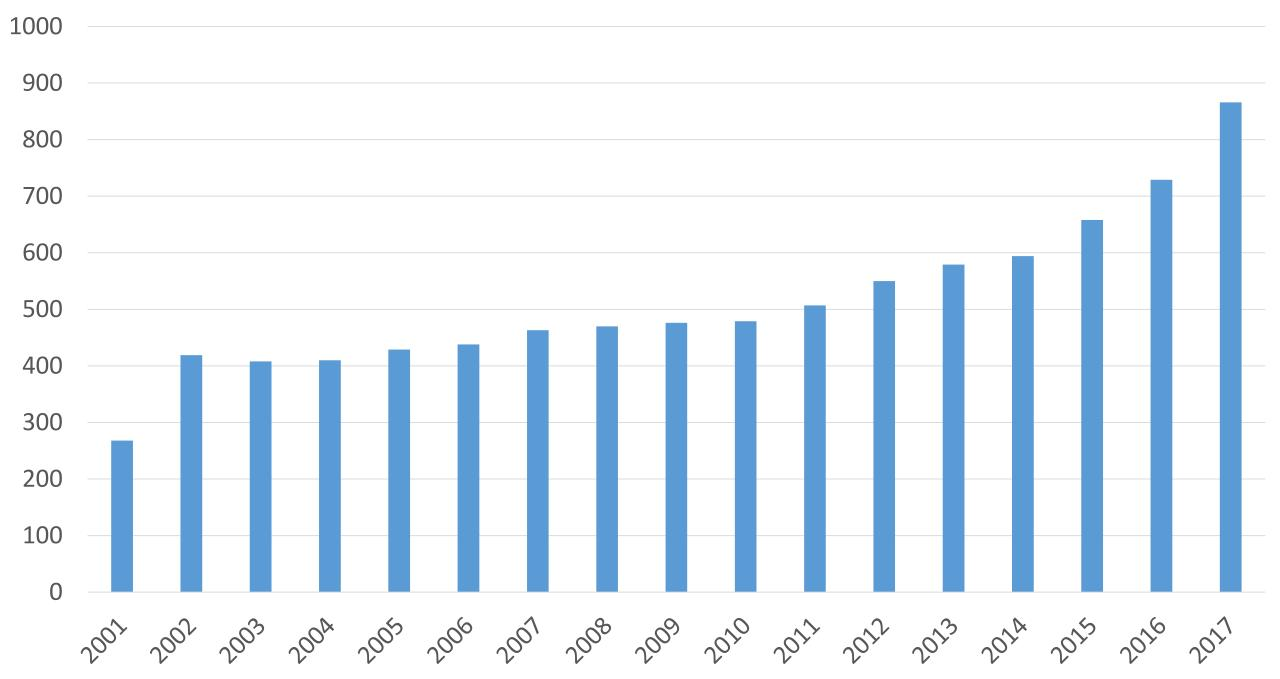
Manual



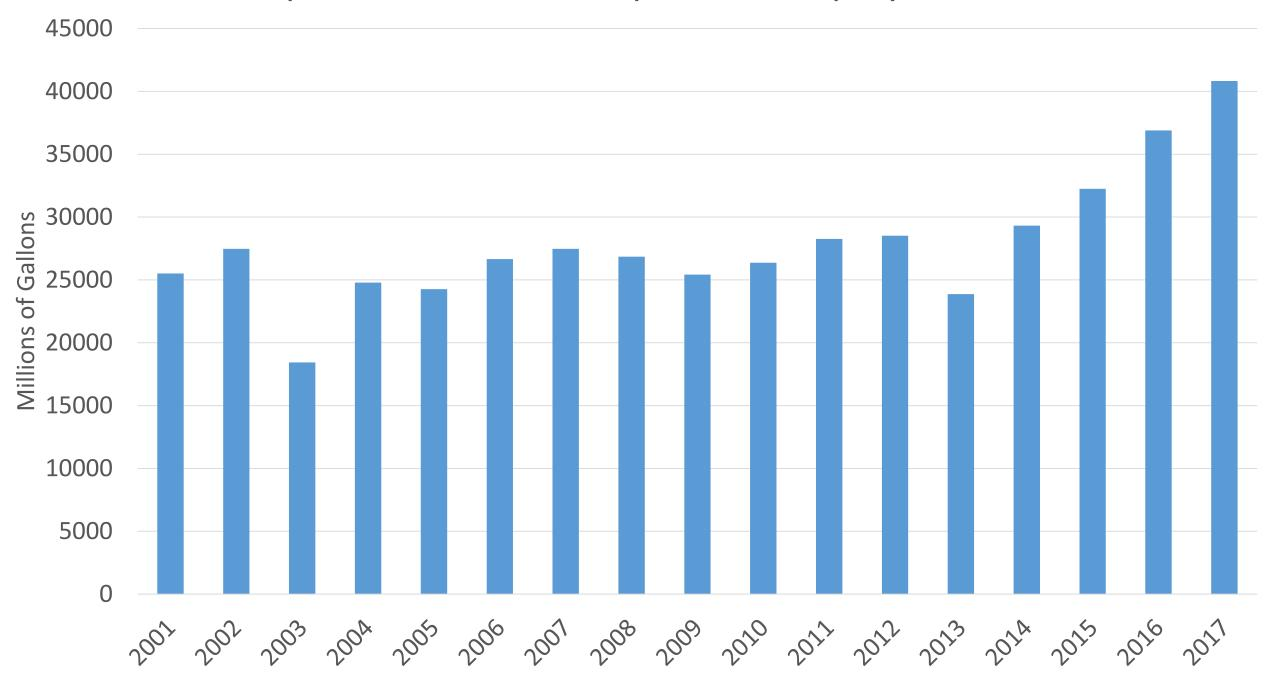


Groundwater Use in the Western Capacity Use Area

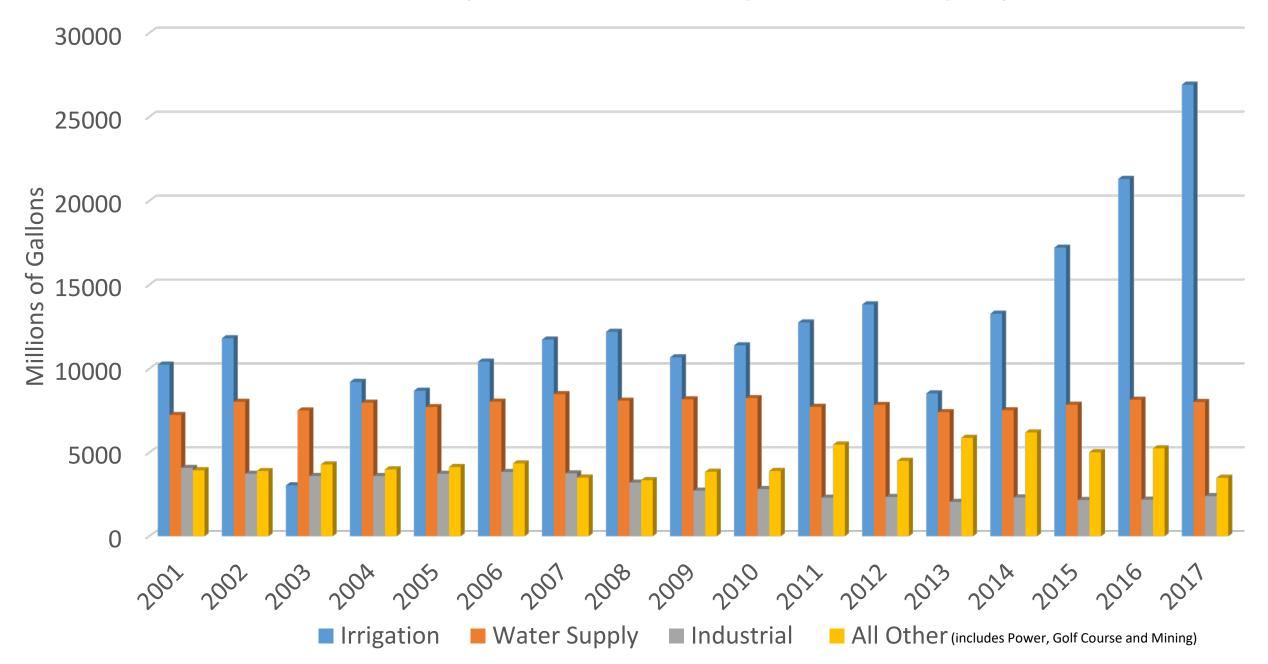
Number of Registered Wells in Proposed Western Capacity Use Area

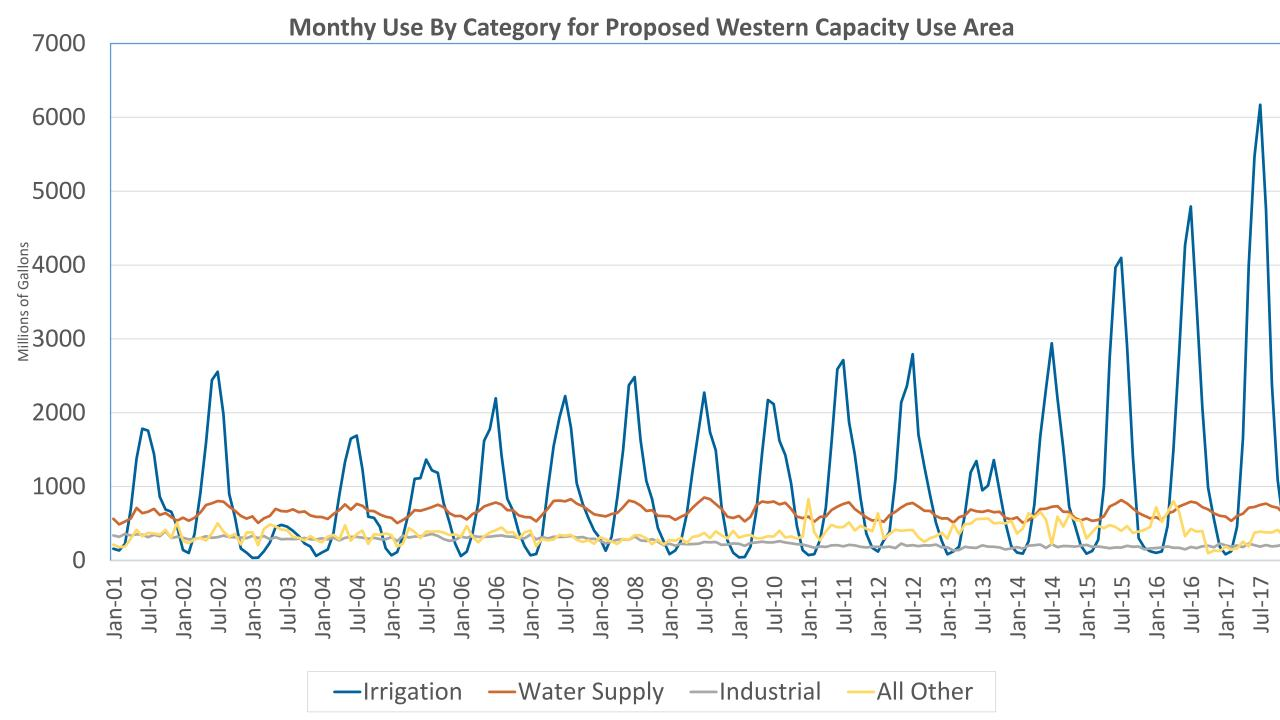


Reported Groundwater Use in Proposed Western Capacity Use Area

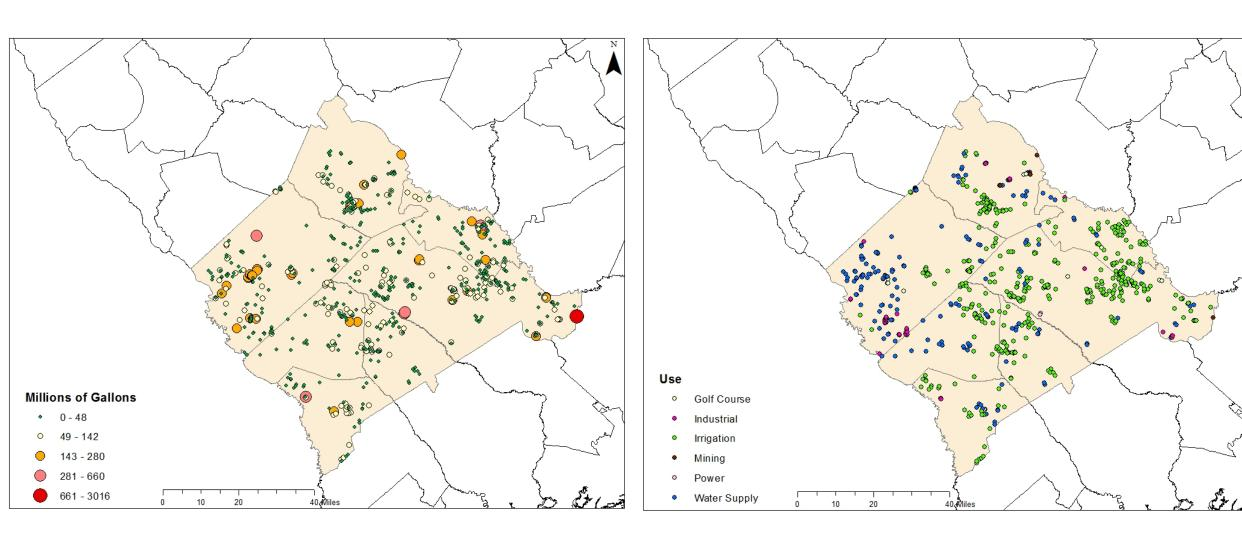


Groundwater Use By Water Use Sector in Proposed Western Capacity Use Area





South Carolina Department of Health and Environmental Control





Alex Butler, Manager Water Quantity Permitting Section butlerap@dhec.sc.gov (803) 898-3575



Permitting Process

- An application and required documentation is submitted to the Department by a potential groundwater withdrawer
- 2. Department reviews application for completeness
- 3. Department performs a technical review of permit
- 4. All new and modified permits are Public Noticed
- 5. A Permit to Construct is issued if new wells are requested to be installed
 - Is not a Permit to Withdraw, only authorized construction of the well(s)
- 6. Permit to Withdraw is issued
 - If a new well was installed, the Department requires well records be submitted prior to issuance of a permit



Groundwater Withdrawal Permit Application Bureau of Water

A. General Information.						
1. Facility Name:						
2. Facility Owner:		7. Contact:				
Facility Address:		8. Contact Address:				
City:State:	Zip:	City:State:_	Zip:			
4. Facility Telephone Number:		9. Contact Telephone Number:				
5. Facility Fax Number:		10. Contact Fax Number:				
6. Owner E-mail Address:		11. Contact E-mail Address:				
12. Type of Application:	New	Modification	Renewal			
13. Total Requested Withdrawal F	Cates.					
A. Million Gallons per Month	r	B. Million Gallons per Year:				
14. Purpose of Groundwater With below should equal total number of	•	number of wells beside description which	ch best applies, total			
Aquaculture (AQ)	Number:	Agricultural Irrigation (IR)	Number:			
Golf Course Irrigation (GC)	Number:	Other (OT)	Number:			
Industrial (IN)	Number:	Water Supply (WS)	Number:			
15. Road map of Facility must be included for application review (please make sure all roads leading to the site entrance are labeled).						
16. Site map of all wells labeled for the facility must be included for application review (wells for agricultural irrigation must indicate fields to be irrigated as well as the size of each field, and crop to be grown).						
17. Describe all groundwater conservation practices in use, or to be in use, including Best Management Practices. (These include, but are not limited to, highly efficient equipment, wetting agents, other water sources, groundwater recycling, withdrawing from alternate aquifer, equipment maintenance.)						

DHEC 2504 (Rev. 11/2017)

Latitude	Longitude	Depth	Screened/Op- en Interval	Est. Yield (In GPM)	Flow Measurement Method
owing table for all w	ells. Use abbr	eviations	provided on prev	ious page for	Type of Use.
Type of Use	Max. monthly withdrawal rate (in million gallons)			Max. yearly withdrawal rate (in million gallons)	
	owing table for all w	owing table for all wells. Use abbr	owing table for all wells. Use abbreviations Type of Max. monthly without	owing table for all wells. Use abbreviations provided on prev. Type of Max. monthly withdrawal rate (in	owing table for all wells. Use abbreviations provided on previous page for Type of Max. monthly withdrawal rate (in Max. yearly

20. F	lease complete the following table for all oth	er sourc		Γ		
Owner ID - Purchased, Effluent, or Surface Water			Type of Use	Million Gallons per Month		llion Gallons Year
В. А	gricultural Irrigation.					
	Field / Course ID		Veget	ation		Acres
1)						
2)						
3)						
4)						
5)						
6)						
7)						
8)						
9)						
10)						
11)						
12)						
			Total	Acres Irrigated:		
2. Gr	oundwater Requirements.					
	Стор	Ler	ngth of Growin	ng Season (wks)	Water	Requirement (in)
1)						
2)						
3)						
4)						
5)						
6)						
7)						

Industry. 1. Describe your operation, including the types of products produced, and the uses for groundwater in the industrial process. Please include reason to use groundwater rather than alternative sources of water.						
process. i.e. If you have 3 seperate co	ability the volume of groundwater to be w poling processes, please list them seperatel	ly by a known name such as 1,2,3, etc.				
Process ID	Million Gallons per Month	Million Gallons per Year				
Processing:						
Cleaning:						
Cooling.						
D. Golf Course.						
1. Number of acres irrigated:						
2. Type of grass on course:						
3. Are there any groundwater altern	atives available?					

E. Public Water Supply.						
1. Current number of customers served:						
2. Current number of taps:						
3. Amount of water sold to other entities (i.e. public water supply, industry, etc.):						
Entity	Amount of Water Sold (million gallons)					
1)						
2)						
3)						
4)						
5)						
6)						
7)						
8)						
F. Signature.						
I hereby certify the information enclosed is true, complete, and that conservation measures will be researched and enacted when economically feasible.						
Printed/Typed Name	Title					
Personal information provided on this document is subject to public scrutiny or release.						
Signature	Data of Constitution					
215TRUME	Date (MM/DD/YYYY)					

An application guideline, permitting process outline, and a brief summary of the Groundwater Use and Reporting Act is included with this application. The Groundwater Use and Reporting Act summary provides the owner with a brief description of the laws that govern this application. The guideline is provided to help the applicant correctly complete the application. The outline provides a list of steps to be completed by the applicant and the Department. It is important that these steps be followed closely, because no action will be taken by the Department until each step in the outline is completed and correct. If any information received is not correct then the party in charge of the permitting will be informed. If the required information is not received, or is late, and the Department is not notified at least 15 days prior, the permit may be delayed, denied, or revoked.

- Site Map showing proposed withdrawal locations
- Proposed well construction diagram
- Additional Information may be needed on site specific basis

*No fee for application



What is needed now?

- Existing registered users do not need to take action until contacted by the department.
 - When the GWMP is approved by the DHEC Board
 - Application for groundwater withdrawal permit will be needed at that time
- New or unregistered users should submit an application for Groundwater Withdraw to DHEC.
 - Permits will be reevaluated and reissued once the GWMP is approved